



# VASAB Vision and Strategies around the Baltic Sea

Ulla Koski Chair of VASAB Committee

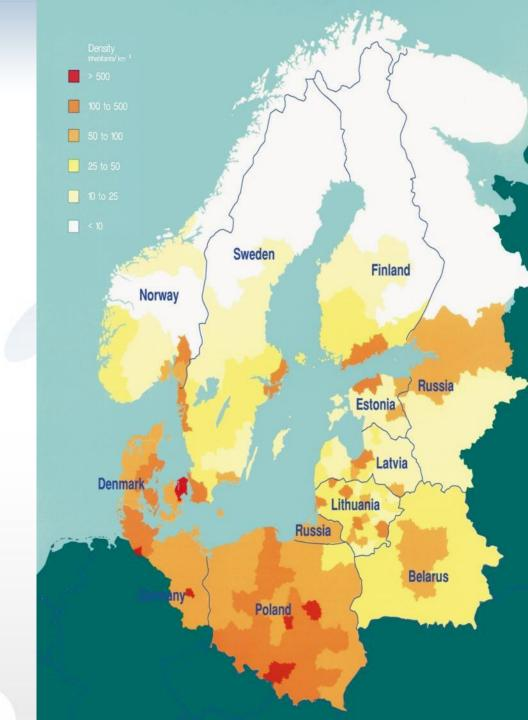
12 December 2013, Helsinki



A cooperation of ministers of the 11 Baltic Sea Region countries responsible for spatial planning and development

### **Organization**

Intergovernmental network
founded in 1992
to promote cooperation on spatial
planning and development
in the Baltic Sea Region





### **Mission**

Prepare policy options for the territorial development of the Region and to provide a forum for exchange of know-how on spatial planning and development between the Baltic Sea countries

### **Coordination**

Since 1994 ministers are supported by Committee on Spatial Planning and Development in the Baltic Sea Region (CSPD/BSR) and permanent secretariat

Since 2007
VASAB Secretariat located in Latvia



#### **VASAB ACHIEVEMENTS**

Defined common vision and principles for sustainable spatial development in the BSR

Inspired transnational spatial planning policy documents within the framework of CEMAT and EU

VISION & STRATEGIES 2010
AROUND THE BALTIC

Provided forum for discussions on the spatial policy issues within the BSR

Improved basic knowledge on spatial development processes and challenges in the BSR


#### Generated transnational cooperation projects

Supported partnership between EU and non-EU countries

Contributed to the INTERREG IIC and INTERREG IIIB
operational programmes for the BSR and
to overcoming incompatibilities among
the INTERREG, Phare
and Tacis programmes


Promoted strategic projects, monitored their results and disseminated the most strategic ones





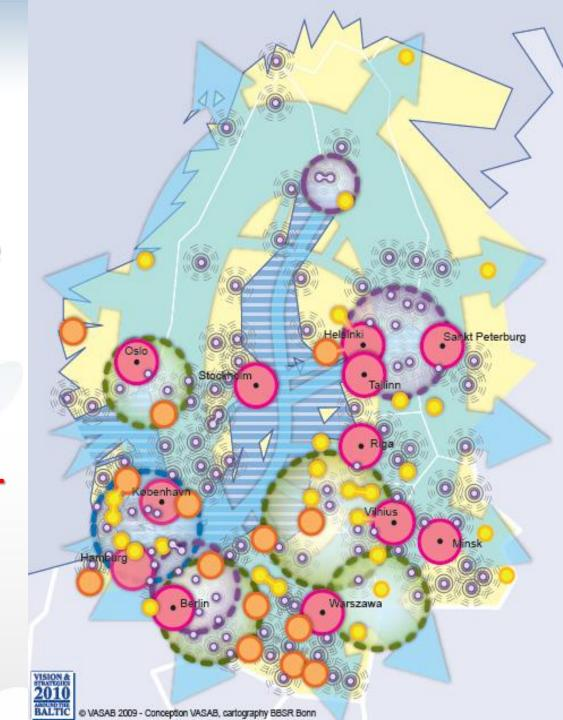
## -COMPENDIUM

on Maritime Spatial Planning Systems in the Baltic Sea Region Countries



VASAB
Long-Term
Perspective for the
Territorial
Development of the
Baltic Sea Region

In 2030 the Baltic Sea Region is a wellintegrated and coherent macroregion





## **Long Term Perspective**

- LTP concentrates on policy themes, where transnational cooperation in spatial planning provides a clear added value:

   (1) urban networking and urban-rural relations, (2)
   accessibility, and (3) sea space planning and management
- LTP particularly addresses territorial disparities in the field of socio-economic development (east-west, north-south, urbanrural divides)
- LTP is complementary to transnational actions of other organisations (no duplication of efforts)
- LTP a combination of policy and (22) actions (involving many stakeholders)



# Long Term Perspective MSP Actions

- Develop a common approach for Baltic Sea Maritime Spatial Planning
- Prepare and implement demonstration projects for some Baltic
   Sea areas of severe use conflicts
- Initiate joint capacity building actions in maritime spatial planning to ensure exchange of experience, promote education availability and to increase competence





## Joint Efforts in MSP

- Joint VASAB-HELCOM MSP WG established in 2010
- Baltic Sea Broad-Scale MSP principles adopted
- Legislative base for MSP
- Ecosystem-approach in MSP
- > ICZM practices in the Region
- Knowledge exchange on good practices in MSP
- Minimum requirements for MSP in the Region
- Roadmap by 2020





# **Pilot Projects**

2002 BALTCOAST: examples on plans and recommendations for planning



**2004/5** Mecklenburg-Vorpommern and Niedersachsen adopt plans covering territorial sea

**2007** VASAB WG on sea use planning and ICZM



VASAB Compendium on MSP in BSR countries





**BaltSeaPlan: January 2009 – January 2012** 



Plan Bothnia: December 2010 – June 2012



PartiSEApate: September 2012 – September 2014



## **Towards**

## **VASAB Ministerial Conference 2014**

- LTP Progress Review Report
- Proposals on actions needed [MS, MSP WG, projects]
- Collecting good practices
- Meeting stakeholders
- National consultations

Ministerial Meeting – Tallinn, 26 September 2014



# Thank you for your attention!

For further information visit www.vasab.org

**VASAB Secretariat in Riga** 

E-mail: info@vasab.org

Twitter: vasab\_org

**Facebook: VASAB**