



Gerhard Heggebø, Norwegian Mapping Agency, Hydrographic Service





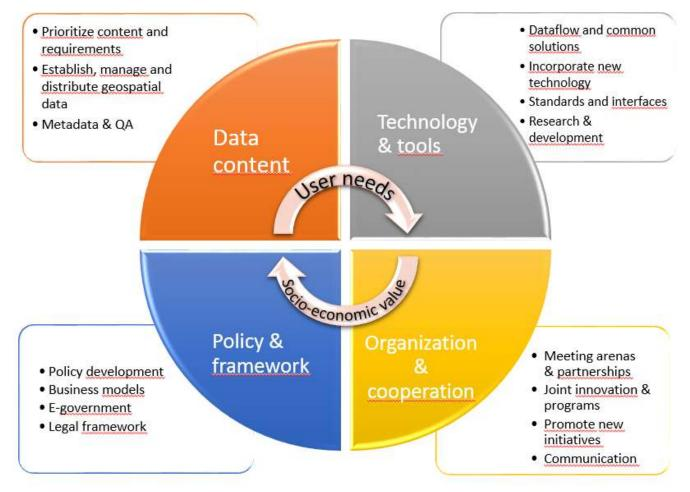








### **Spatial Data Infrastructure**














# Support the marine spatial planning process in Norway with authoritative data

#### Main stakeholders

- Norwegian Environment Agency
- Norwegian Mapping Authority
- BarentsWatch
- Directorate of Fisheries
- Institute of Marine Research
- Norwegian Coastal Administration
- Norwegian Maritime Authority
- Norwegian Petroleum Directorate
- Petroleum Safety Authority
- Norwegian Radiation Protection Authority
- National Institute of Nutrition and Seafood Research
- Norwegian Polar Institute
- Norwegian Mapping Authority









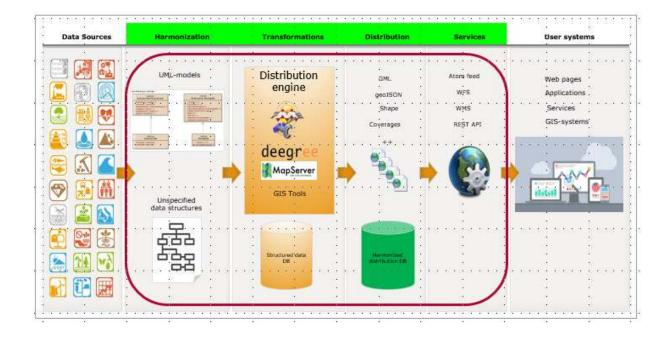




#### The data foundation

#### Key elements:

- Thematic datasets provided by the corresponding sectoral authority (data owners)
- Data available through standardized geospatial services by the individual data owner.
  (Mainly OGCs WMS, WMS-T, and WFS at the moment).
- Datasets and services documented by the data owner through metadata registrations in the national SDI (official announcement / productifiction of a dataset / service)
- Terminology and cartography harmonized and adjusted to the user needs





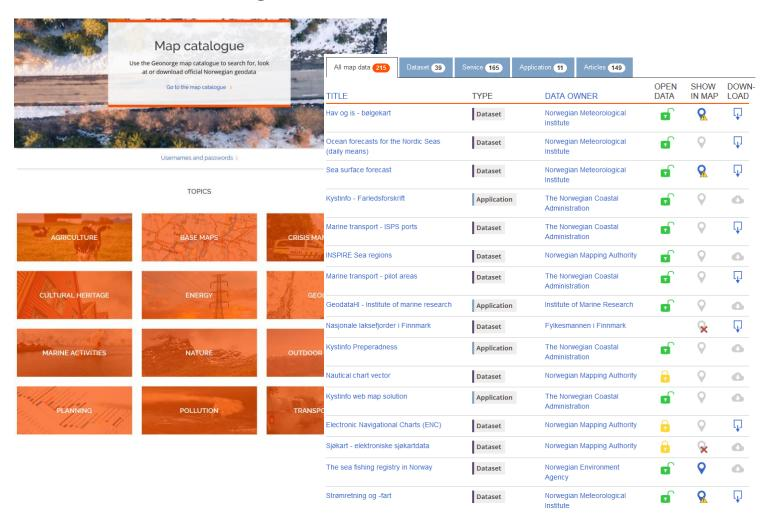








## Geonorge.no



#### Distributions

#### The service

TITLE	TYPE	DATA OWNER	OPEN DATA	URL	SHOW IN MAP	FORMAT
Særlig verdifulle og sårbare	WFS service	<u>Norwegian</u>		Ē.	<b>Q</b>	GML
områder WFS		<b>Environment</b>				
		Agency				
Datasets the service op	erates on	DATA OWNER	OPEN DATA	DOWN- LOAD		FORMAT
Valuable areas in marine	External download site	Norwegian		Φ		ESRI Shape
areas		<b>Environment</b>				
		Agency				

#### Contact information



#### Contact metadata:

wms@miljodir.no - Norwegian Environment Agency

#### Contact owner:

wms@miljodir.no - Norwegian Environment Agency

#### Contact publisher:

wms@miljodir.no - Norwegian Environment Agency

#### Distribution



Distribution type: WFS service

Get Capabilities Url: http://wms.miljodirektoratet.no

/geoserver/svo/ows [2

Units of distribution: landsfiler

#### Constraints

Use limitations: No conditions apply Access constraints: Open data

Reference laws: Stortingsmelding











# **Harmonizing cartography**







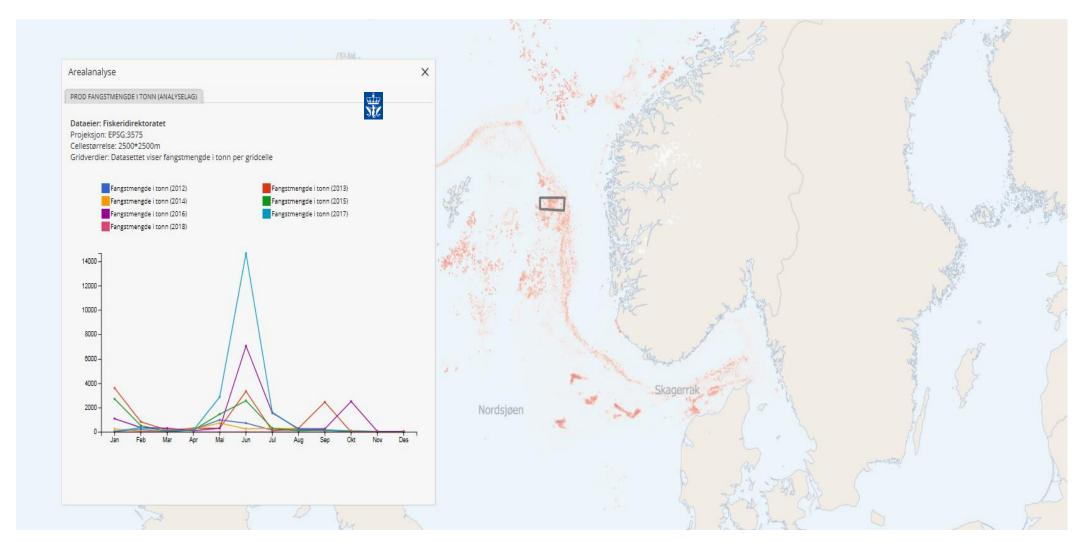








### **Geospatial statistics**







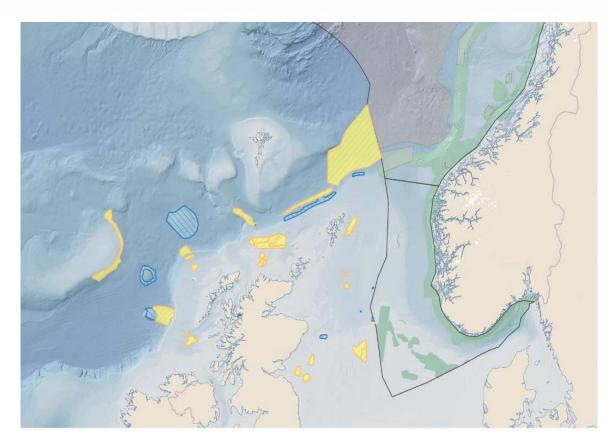






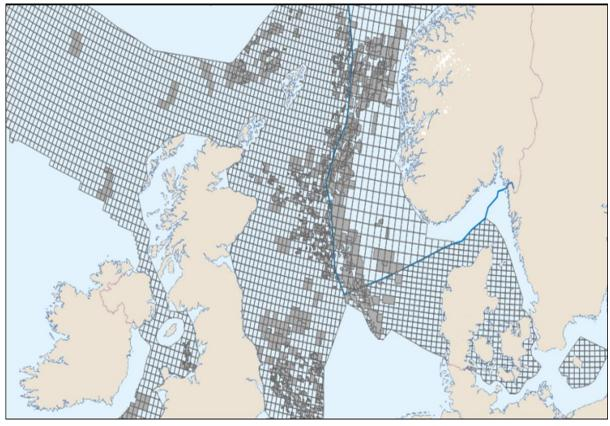


### Re-use of data and services in a cross-boarder setting



Example from marine regulations - UK and Norway

Example from licencing systems - Norway, UK, Denmark













### **Examples**

#### Status at the moment:

- 30 main data categories available through MSMT
- 12 governmental agencies with responsibilities within the marine domain, provide their data respective thematic datasets and geospatial services











### Base map **►**











### Base map (+ bathymetry) ≥



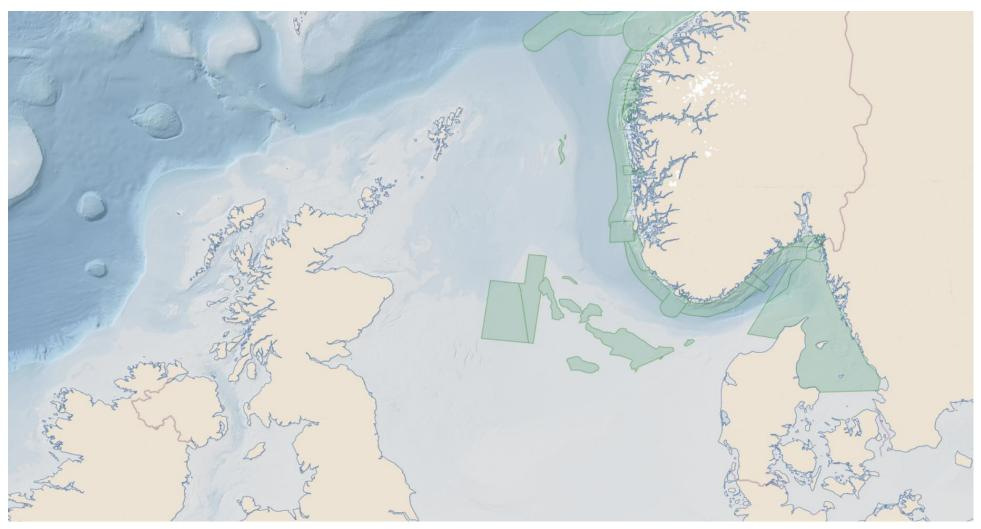














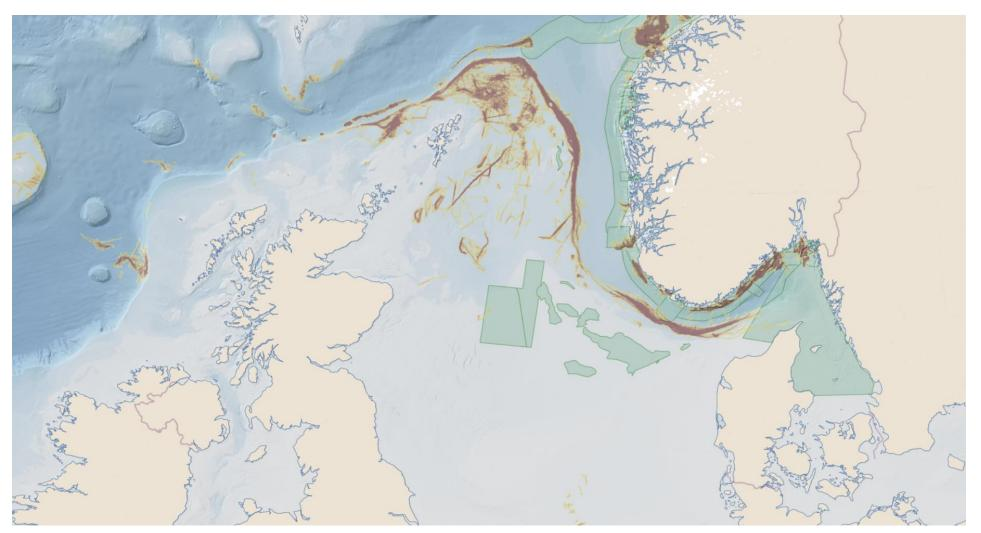








### 













# Valuable marine areas

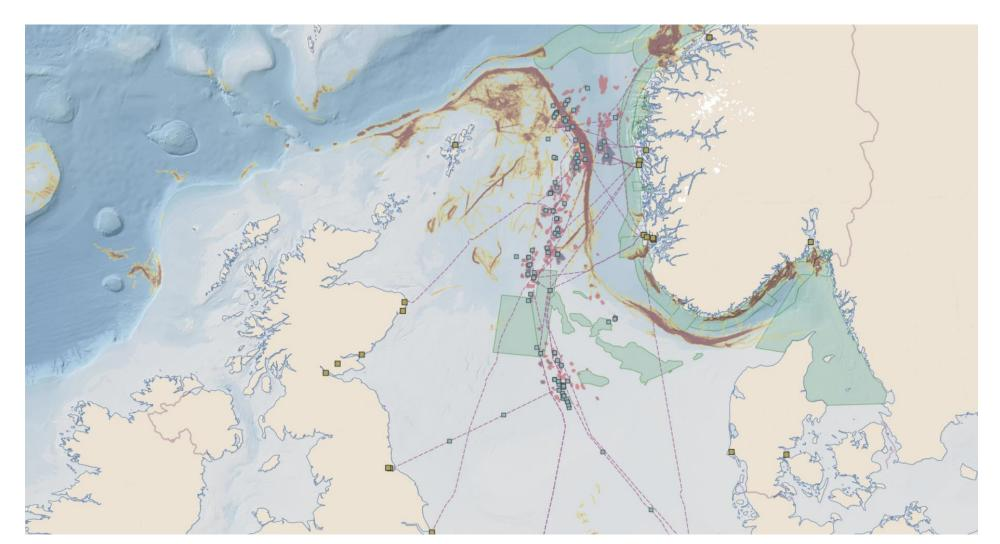


Petroleum activity 💃 + Commercial fishing 🕏 +



🖺 + Base map 🔽











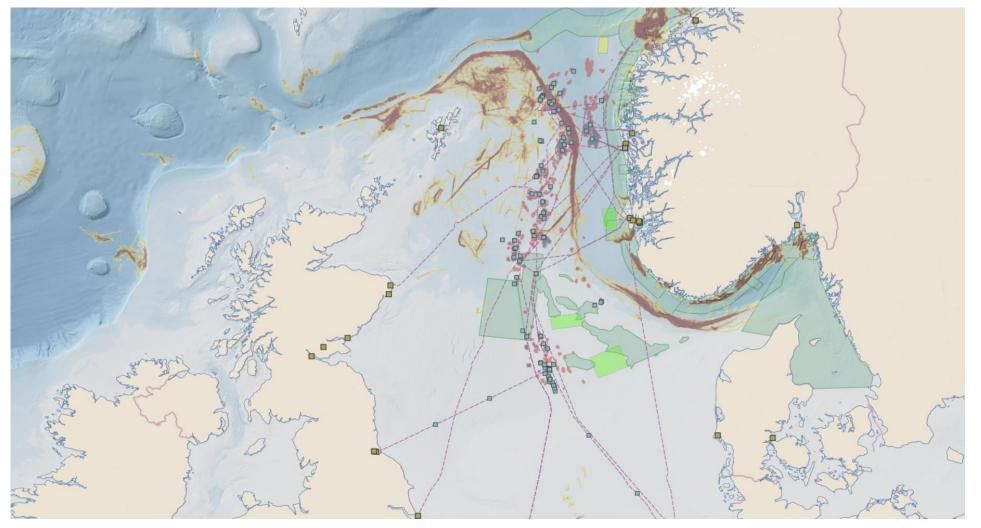




### Offshore wind farm assessments 4 Petroleum

activities # + Commercial fishing # + Valuable

marine areas + Base map -













# Thank you!

https://kart.barentswatch.no/arealverktoy

