**19th EUROPEAN WEEK of REGIONS and CITIES** 





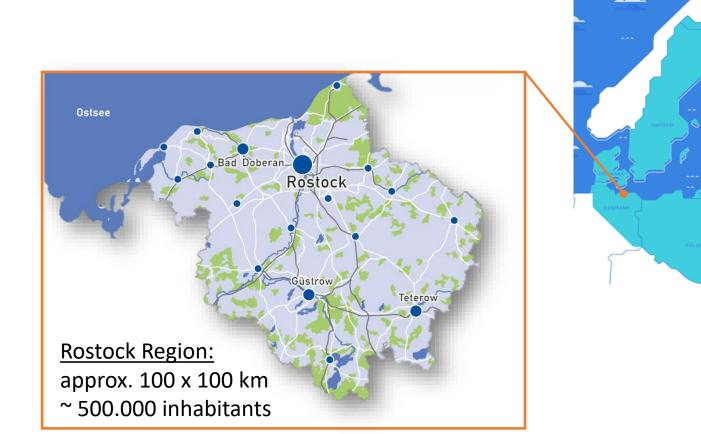
VASAB's Long-Term Perspective and regional development: A view from Rostock Region

Dr Holger Janßen Planning Association Rostock Region











Territory of VASAB members: approx. 2000 x 2400 km ~ 100.000.000 inhabitants









#### #EURegionsWeek





#### WHAT WE NEED TO DO

Pearls: urban networking, urban-rural partnership, functional regions

Strings: internal and external digital and physical connectivity

Patches: blue sea and green territory, sustainable development and planning at sea and land

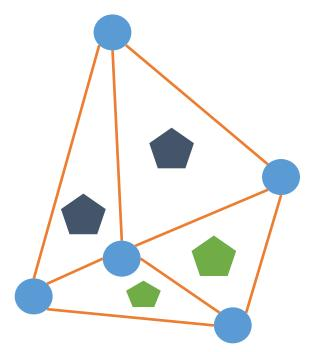
Systems: integrated sustainable maritime and spatial planning and management







Pearls, strings, patches, ...



..., systems



Development in Rostock Region is clearly driven by pan Baltic patterns and processes





# **19th EUROPEAN WEEK of** REGIONS and CITIES

## Together for Recovery

Tallinn and Rostock: The two largest ammonia/hydrogen hubs in the BSR





European Commission

Hydrogen for Climate Action

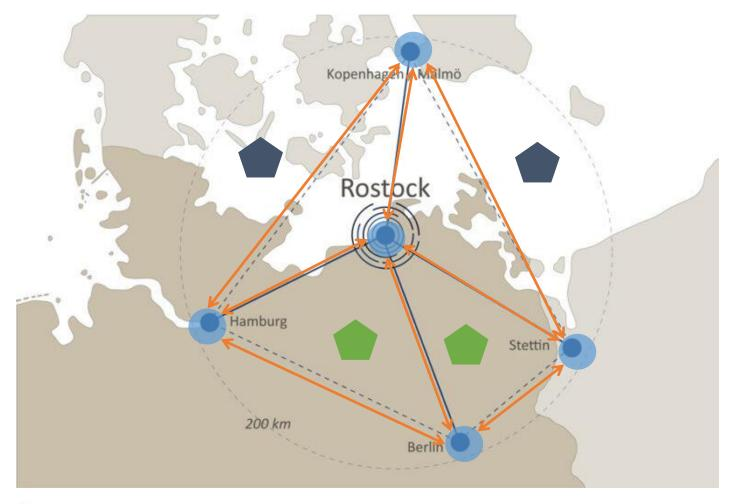












Pearls, strings, patches, systems – a living pattern



# th EUROPEAN WEEK of **REGIONS and CITIES**



## **Together for Recovery**

#### VASAB develops strategic visions for Baltic Sea Region (BSR):

The first common vision sketched in 1994 identified overall spatial structure of the BSR:



· Pearls: system of cities and urban settlements

• Strings: effective and sustainable interlinking infrastructure networks

 Patches: selected types of land uses in non-urban (rural) areas supporting dynamism and quality of life

 System: spatial planning in function (planning institutions, rules and procedures)

#### VASAB Long-Term Perspective for the Territorial Development of the Baltic Sea Region (VASAB LTP) was adopted in 2009:

- Highlights the current territorial development trends and challenges
- Presents a territorial cohesion perspective for the BSR in the year 2030
- Proposes concrete actions to stimulate territorial development potentials to overcome

#### ۰ VASAB LTP THEMES:

existing gaps

Urban Networking and Accessibility **Urban-Rural Cooperation** 

Maritime Spatial



#### VASAB Long-term Perspective is much more than a vision, it is a work plan!

Action:

- Title: ...
- Objective: ...
- Timeline: ...
- Responsibility: ...







#### Action:


- Title: ...
- Objective: ...
- Timeline: ...
- Responsibility: ...

# What each of us does has an impact on the other.

So let's do it together, in a coordinated and planned way.
















Dr Holger Janßen Secretariat of the Planning Association Rostock Region

www.planungsverband-rostock.de

