







emerging Maritime Spatial Planning North and Baltic Seas Region



Denmark's maritime spatial plan

Denmark's maritime spatial plan has been issued as a digital executive order. This means that all relevant information about both the content of the maritime spatial plan and any consultations and historical versions of the maritime spatial plan can be found here. You can also view service information that is not part of the executive order by clicking on the layer icon in the right corner.

i

Go to heering

Getting started

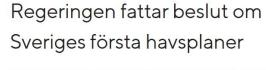
§ Click on the map to see the regulations for the area

See all consultations

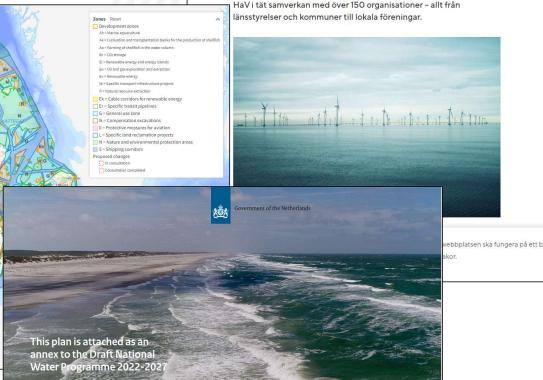
See historical versions of the maritime spatial plan

Q Search for zones

Find more instructions under the "Help" tab at the top.



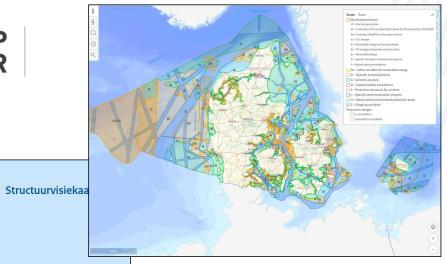
Hur bör havet användas på bästa sätt? Svaret finns i de havsplaner som regeringen nu fattat beslut om. Havsplanerna har tagits fram av HaV i tät samverkan med över 150 organisationer – allt från länsstyrelser och kommuner till lokala föreningar.



Water Programme 2022-2027


Draft North Sea Programme 2022 – 2027








het besluit over de mogelijke aanwijzing van Bruine Bank als Natura 2000-gebied wordt in 2016 genomen zoekgebied bodembeschermende maatregelen





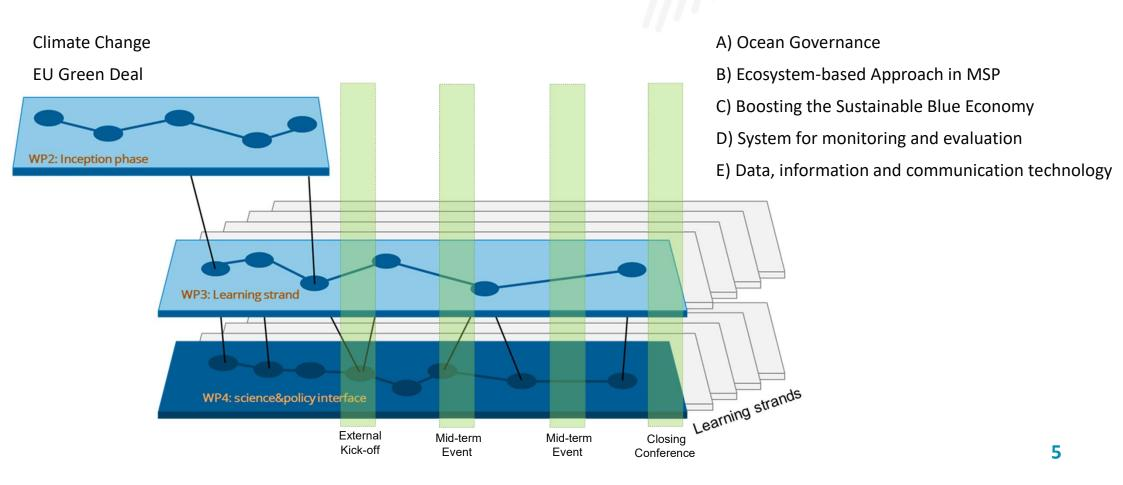


Climate Change, EU Green Deal





eMSP NBSR

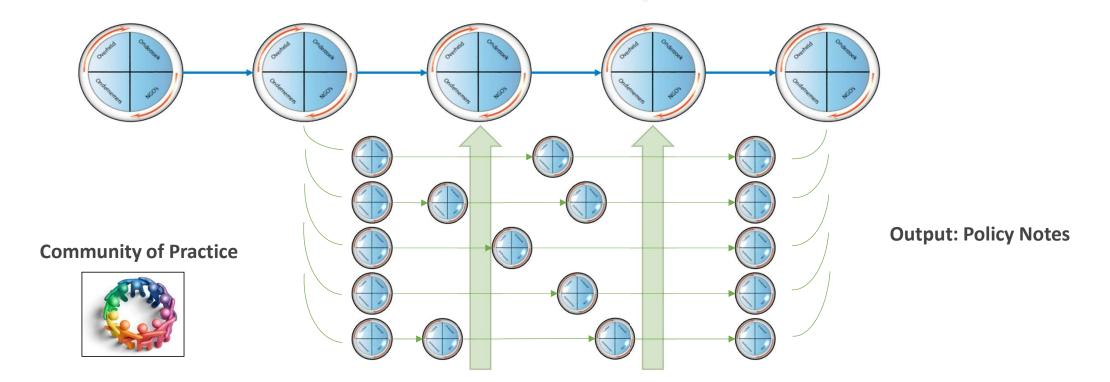
















- Duration: 30 months
- Start Date: 01 Sep 2021
- Netherlands (leadpartner)
- France
- Belgium
- Denmark
- Germany

- Poland
- Latvia
- Finland
- Sweden





























